

## **VIII.** Appendices

- A. Wood County Recreation Map
- B. Wood County Community Survey Summary
- C. Powers Bluff County Park Concept Plan
- D. Municipal Park and Recreation Facilities
- E. 2019-2023 Wood County Parks and Forestry CIP
- F. Development Standards For Park and Recreation Facilities
- G. Outdoor Recreation Grant Programs Administered by the WDNR
- H. Wood County ATV/UTV Planning Map
- I. Wood County Bicycle Map (WDOT)

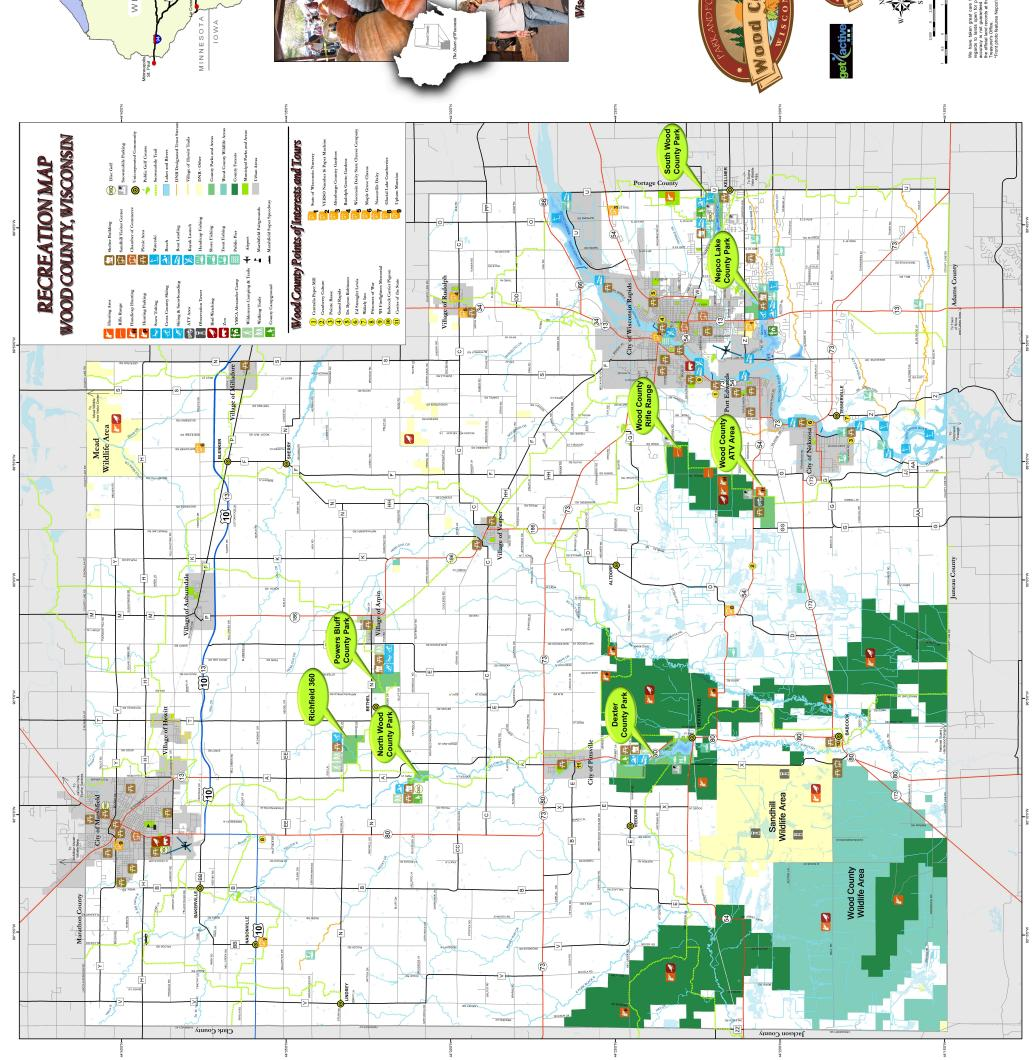


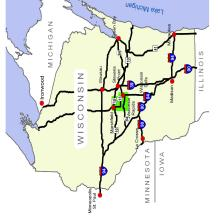
#### PAGE INTENTIONALLY LEFT BLANK



Wood County Recreation Map

#### PAGE INTENTIONALLY LEFT BLANK











Recreation Map

A


Aunoj pook



We have taken great care to insure the accuracy with regards to bands open for public use. However, 100% accuracy is not guaranteed or implied. Please consult the official land records at the Wood County Courthouse Treasures Office.

By Phone: (715) 421-8422 Via E-Mail: parks@co.wood.wi.us Find us on Facebook at: www.facebook.com/Wood-County-Park-Forestry-Department-204221776296438/

Wood County Park & Forestry P.O. Box 8095 400 Market Street Wisconsin Rapids WI 54495-8095



# Powers Bluff County Park 6990 Bluff Dr., Arpin, WI 54410

approximately 17 miles northwest of Wisconsin appds, or 15 miles southeast of Marshfeld. Tc here, take U.S. Highway 10 or from State High 73 via County Highway E.

Bestrooms
 Soow Hill Side
 Soow Hill Side
 Down Hill Side
 Down Hill Side
 Down Hill Side
 Down Hill Side
 Downhill Side
 Downhill
 Downhill Side
 Downhill
 Downhil

The park is 160 acres in total. Severity acres of the park is 160 acres in total. Severity acres of the acres and the acres acres and the acres acres and the acres acress acres acr

Where sports include downly skilling, anowing the short service sports include the service sports include the service sports service service sports service sports service service service sports service service



Nepco Lake County Park 1410 Griffith Ave., WI Rapids, WI 54494

Hiking/ Cross Country

Wisconsin Rapids County Highway Nekoosa Papers. te Highway 13 (er 1977, this 125-acr be used for public reation.

The 125-acre park eatures a beach area, one boat launch,

c) A start in each area to ach and a beginning to the start in a start of the st

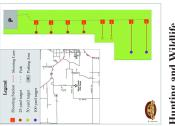
The trails differentiat depending on the season. Winter use includes cross countur skiing and snowshoe





hiking and biking

Wood County Rifle Range Marsh Rd., WI Rapids, WI 54494



The Vood County Rifle Range is located 31, milss west of Wisconen Rands. To get a more than state attraction of the county difference that we have a state that the state attraction of state attr

## Hunting and Wildlife

wood Convity is great-lumitor desclaration for many different types of wildle including wilths-stated desr-grouse, physisant, and game, part, and migratory plats, among plats. There are thousands of derive of publich-accessible and for huming are thousands of derive of publich-accessible and for huming are avoid to the state of publich-accessible and for huming are avoid to the state of publich-accessible and for huming are avoid to the state of publich-accessible and for huming are avoid to the state of publich-accessible and for huming are avoid to the state of publich-accessible and huming has any avoid to the state of the state of the accession of the state of the state of the state of the avoid block comprehension of the state of the state and the county of and before verturing out into the wildermest-and the county of the and accessing state of the state.

There are many artes in Wood Courty that can the affect when a sampling the wave and solution and the southware period sampling that wave are shown located in the southware period canny. Sampling Willie Areas is managed as a multife demonstration areas. It areas as a human behaviory not effect of management there addressour wildly, but when the southware and sampling the southware and effect of management there addressour wildly, but when effect of the southware addressour wildly, but when the southware and sampling the southware addressoure the southware addressoure and southware addressoure and southware and southware addressoure wildly and southware southware addressoure and southware addressoure with a southware southware addressoure and southware addressoure addressoure addressoure southware addressoure and southware addressoure addressoure addressoure southware addressoure and southware addressoure addressoure addressoure southware addressoure addressoure addressoure addressoure addressoure southware addressoure addressoure addressoure addressoure addressoure southware addressoure addres

nds, forests, and with to habb or relation of the second metal and wildlife watching, beating, and dog training, aution and Visitor Center provides opportunities to learn about natural resources and action and Visitor Center provides opportunities Wood Courby Wildlife Area is another beaufful place to excerte in. The startist of sporter with whethers, hitters are places, naturalists and others with word Courty. Wildlife Area for a constant was and the starting of the starting and the Area for a constant was another and another and county, contains nearly 30,000 cares of wetlands, forests, and county, contains nearly 30,000 cares of wetlands, forests, and starting area for 30,000 cares of wetlands, forests, and pass for the newly constructed Starton N. Wead Education and Vusitor Centri-beat history.













#### Wood County Community Survey Summary

#### PAGE INTENTIONALLY LEFT BLANK

## Community Survey Summary

## Wood County Parks, Recreation and Open Spaces Plan

## May 2018

Compiled by: Wood County Department of Planning & Zoning



In collaboration with: Wood County Parks and Forestry Department



PAGE INTENTIONALLY LEFT BLANK

#### **INTRODUCTION**

In 2017 Wood County began updating its 2011 Parks, Recreation and Open Spaces Plan. A public participation strategy was identified early in the planning process to foster public involvement at all stages of the plan update. Public participation helps to ensure that the plan truly reflects the needs, opportunities and desires of the community. Furthermore, it is essential to the overall success of the plan. A community survey was one means of collecting public opinion.

The purpose of the community survey was to gather resident and visitor input for the Wood County Parks, Recreation and Open Spaces Plan - 2018. Specifically, the survey gathered information on county park usage, preferred outdoor recreation amenities/activities, community values, and attitudes towards future recreational development in Wood County.

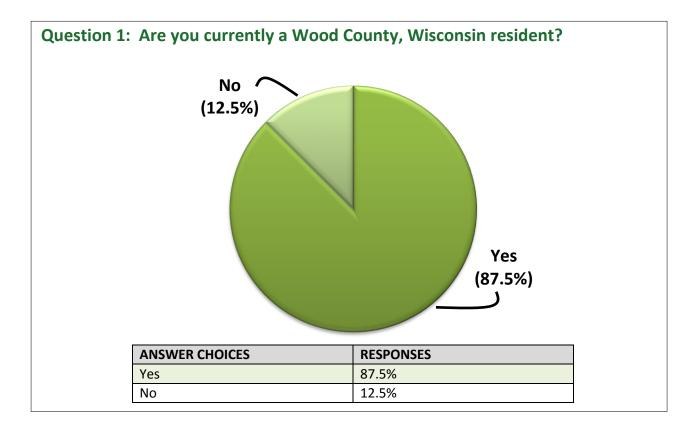
The survey was available to Wood County residents and visitors from January 26<sup>th</sup> to March 1<sup>st</sup>, 2018. The survey was available

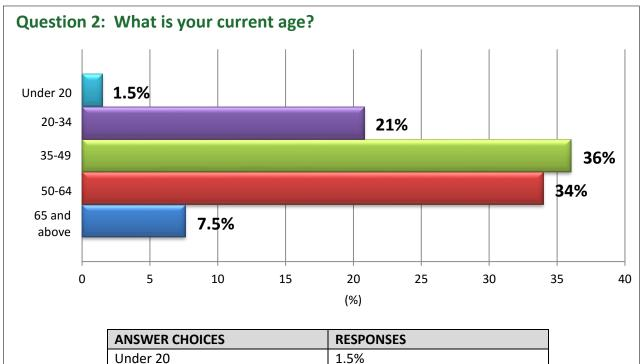
Camping Habitat Walking Wazeecha Campgrounds Bluff Snow Water View Tubing ATV/UTV Lakes Hiking Trails Need River Beaches Space Forest Develop Recreation Fishing Activities Wood

online or by hard copy upon request. Survey notice platforms included: email, Facebook, radio, local newspapers, Wood County website, and others. Additionally, 500 postcards were sent out randomly to residents located in all of Wood County's local communities (city, village, and town).

#### A total of 591 surveys were completed.

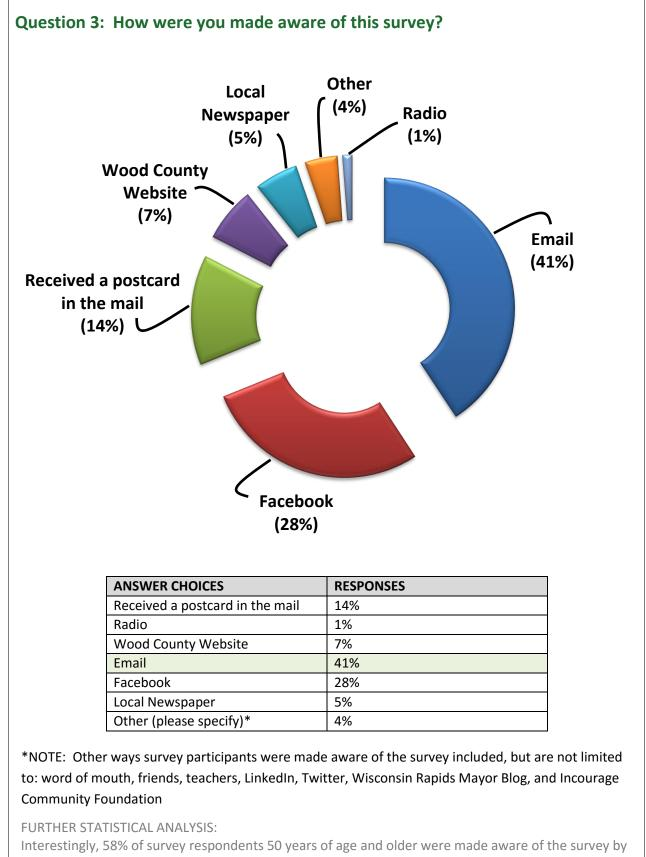
This report summarizes the needs, desires and attitudes of the general public in regard to the Wood County recreation system. The report presents numeric tabulation and graphic representation of the questions and answers in the community survey. In addition to numeric data, respondent's additional comments are provided. The input collected through this survey will be incorporated into the 2018 plan update. Results of this survey will provide guidance for recreational decisions over the next (5) five years.

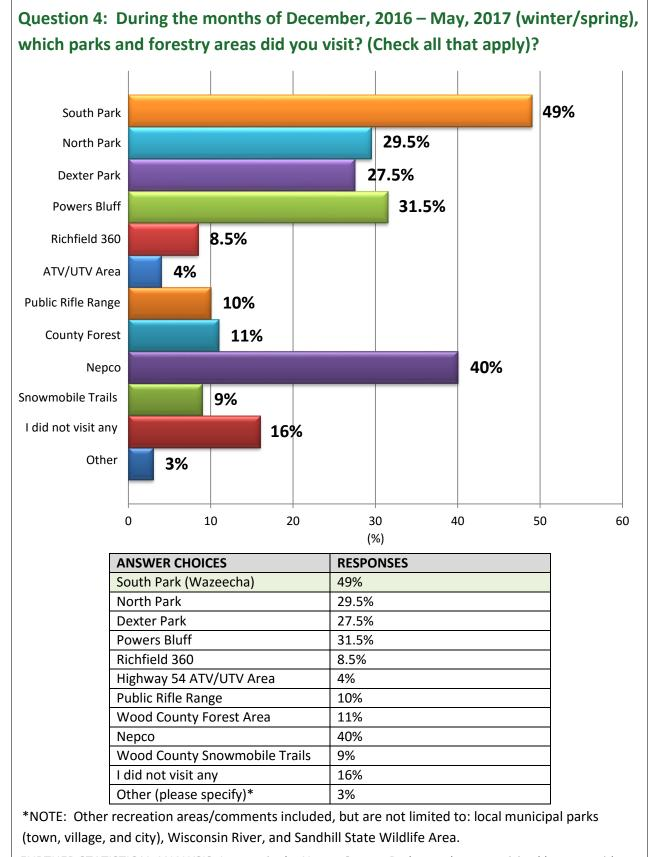




ANSWER CHOICES	RESPONSES
Under 20	1.5%
20-34	21%
35-49	36%
50-64	34%
65 and above	7.5%

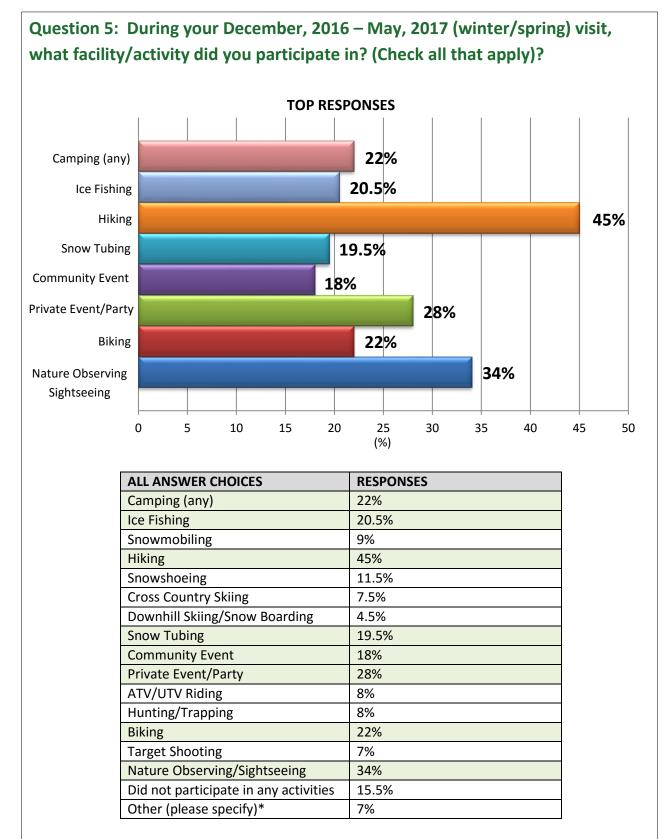
Page 2





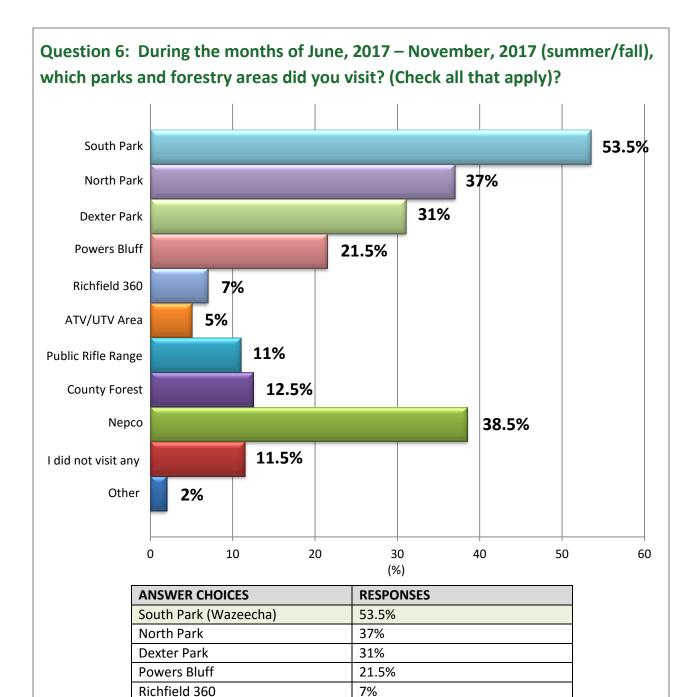
FURTHER STATISTICAL ANALYSIS: Interestingly, Nepco County Park was the most visited by nonresidents.

Community Survey Summary / Wood County Parks, Recreation and Open Spaces Plan



\*NOTE: Other activities/comments included, but are not limited to: walking, running, disc golf, horseback riding, and geocaching.

Community Survey Summary / Wood County Parks, Recreation and Open Spaces Plan



\*NOTE: Other recreation areas/comments included, but are not limited to: local municipal parks (town, village, and city), Wisconsin River, and Sandhill State Wildlife Area.

FURTHER STATISTICAL ANALYSIS: Interestingly, Nepco & North County Parks tied for the most visited by nonresidents.

5%

11%

12.5%

38.5%

11.5%

2%

Community Survey Summary / Wood County Parks, Recreation and Open Spaces Plan

Highway 54 ATV/UTV Area

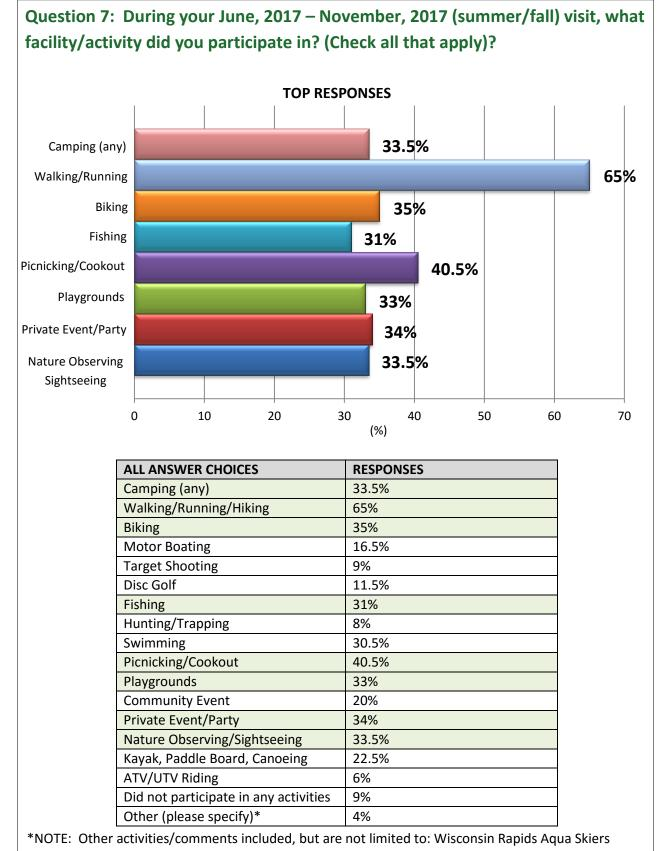
Wood County Forest Area

Other (please specify)\*

Public Rifle Range

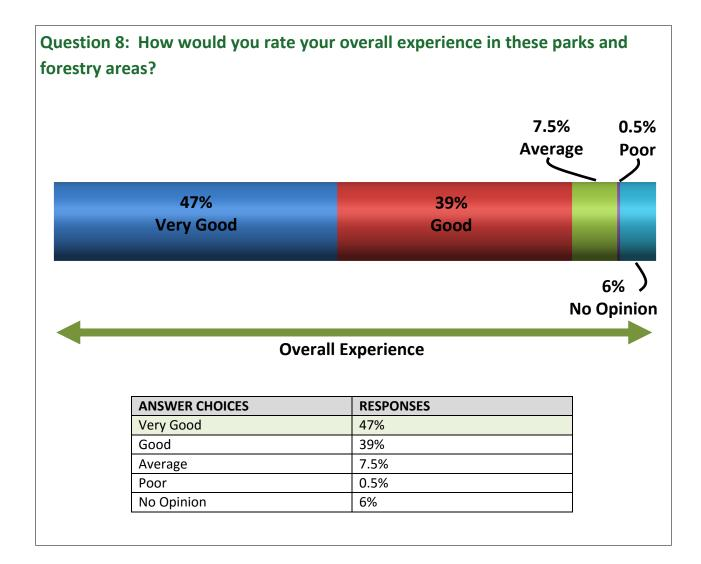
I did not visit any

Nepco

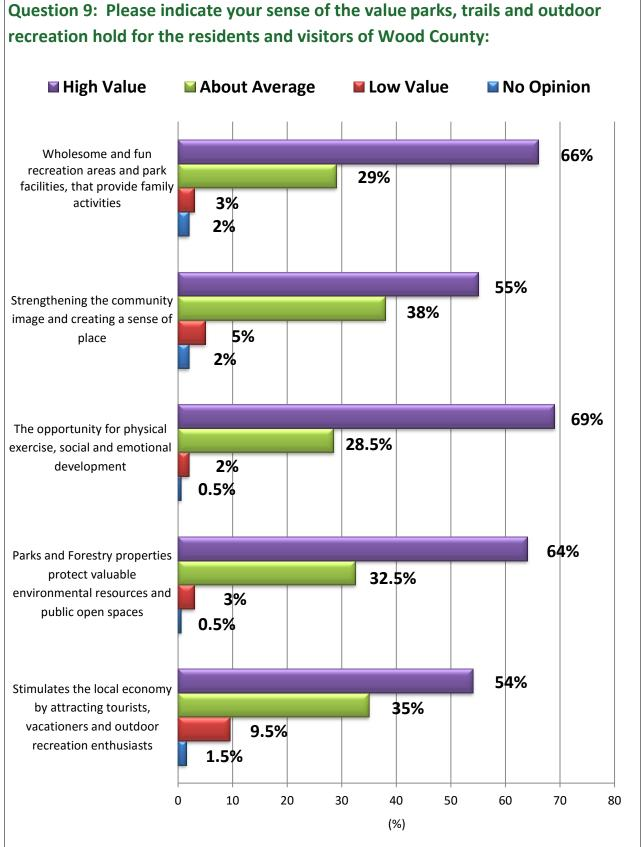


shows, horseback riding, metal detecting, and geocaching.

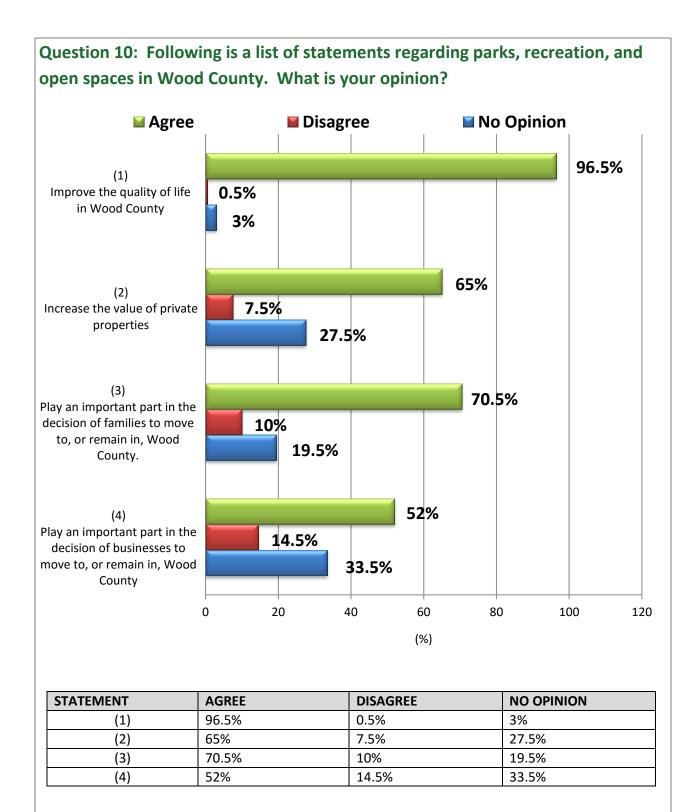
Community Survey Summary / Wood County Parks, Recreation and Open Spaces Plan



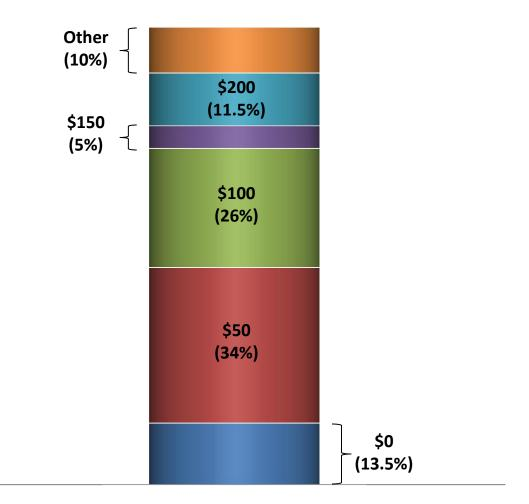
Page 8



Community Survey Summary / Wood County Parks, Recreation and Open Spaces Plan



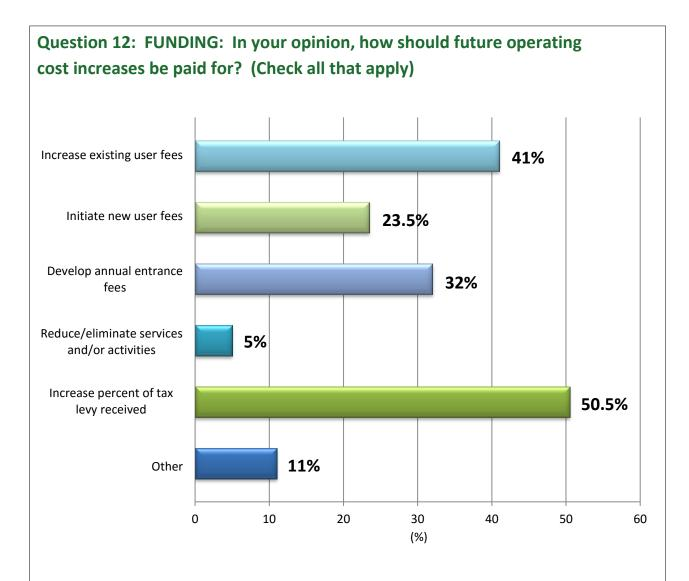
Question 11: FUNDING: Currently, the Wood County Parks and Forestry Department is funded with a combination of: user fees, timber sales, grants and tax levy dollars from property and sales tax. If you could decide, how much of your household tax dollars would go towards maintaining the parks and forestry areas in Wood County every year?



ANSWER CHOICES	RESPONSES
Other (please specify)*	10%
\$200	11.5%
\$150	5%
\$100	26%
\$50	34%
\$0	13.5

\*NOTE: Other amounts/comments included, but are not limited to: \$10, \$20, \$25, \$30, less than \$50, same as current amount, increase from current amount, and no opinion/not sure.

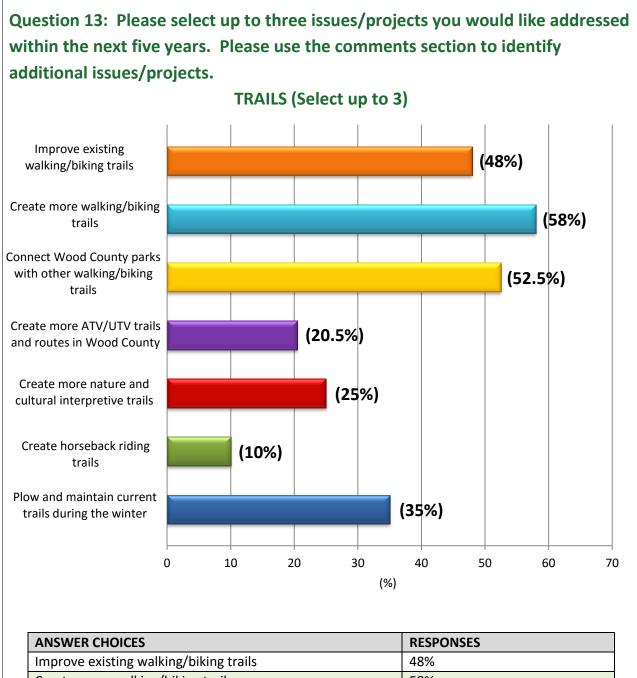
Community Survey Summary / Wood County Parks, Recreation and Open Spaces Plan



ANSWER CHOICES	RESPONSES
Increase existing user fees (camping, skiing, tubing, etc.)	41%
Initiate new user fees (disc golf, single track bike trails, etc.)	23.5%
Develop annual entrance fee for parks (e.g. state park vehicle sticker)	32%
Reduce/eliminate services and/or activities	5%
Increase percent of tax levy received	50.5%
Other (please specify)*	11%

\*NOTE: Other comments included, but are not limited to: donation boxes, grant funding, fundraising activities, rental equipment, volunteers, increase timber sales, spend responsibly, sponsorships, and develop activities/facilities that generate revenue.

FURTHER STATISTICAL ANALYSIS: Surprisingly, 48% of nonresidents survey respondents selected "increase existing user fees". This was the top selection for nonresidents.



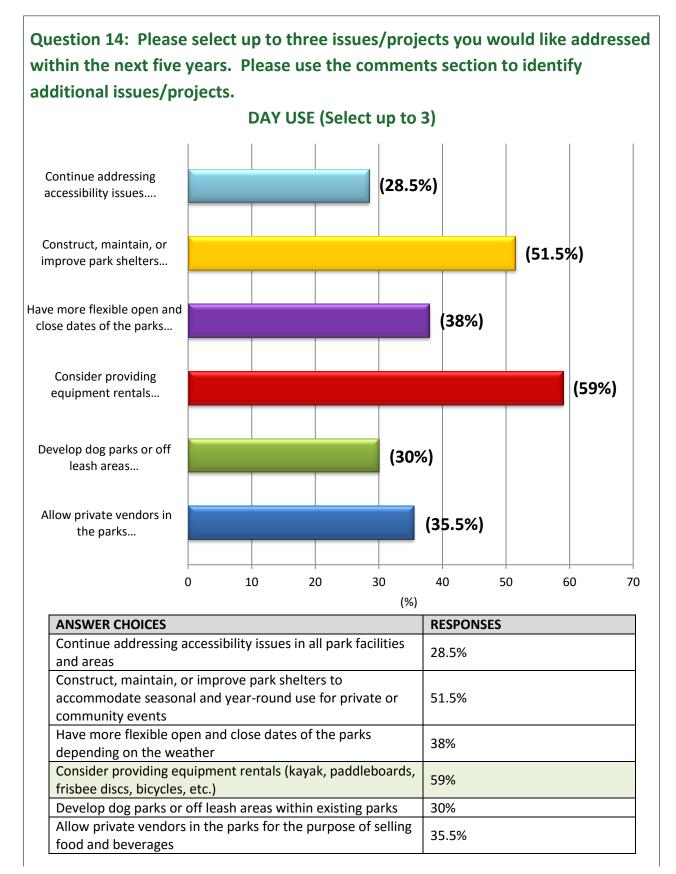
inprove existing waiking, biking trais	4070
Create more walking/biking trails	58%
Connect Wood County parks with other walking/biking trails	52.5%
Create more ATV/UTV trails and routes in Wood County	20.5%
Create more natural and cultural interpretive trails	25%
Create horseback riding trails	10%
Plow and maintain current walking trails during winter	35%

#### COMMENTS FOR QUESTION 13 CONTINUED ON NEXT PAGE

#### **QUESTION 13 CONTINUED**

#### **Comments**

- It would be nice if we could get the South Wood County bike trail paved in all areas. Gravel can be tough on little kids riding bikes.
- It's ridiculous the county doesn't have an ATV system.
- > Trail connections make more tourists come in.
- > Add more single track mountain bike trails like Wausau did (@Sylvan Hill).
- > Keep in mind accessibility and ease of mobility.
- Wood County needs to develop ATV/UTV trails in the County Forest that connect into the Jackson County system.
- > Connect only when distances are short and right of ways exist or are granted.
- ➢ None, if it increases cost.
- Market what you have. I grew up here and some of this is new to me.
- I'm involved with trails in the Village of Hewitt and I realize the challenges involved. Possibly improved coordination between municipalities would help.
- Leave them alone, I like the wild look.
- Nepco trail segments named (1,2,3,A,B,C,etc) mapped & signed.
- More mountain biking single track.
- I've had many people say they would like to see walking/biking trails connecting North Wood Co Park to Dexter Park and so on, to enable families to hike/bike in the area, without (minimize) having to be on State/Co. Highways to make biking/hiking safer for children and adults.
- I am involved in a local hiking group that meets weekly and we explore the hiking trails in Wood County. Powers Bluff is the premier and we have done wildflower and birding tours. Also the Puff Creek area was enjoyed (could improve direction signage in some spots).
- Connect Nepco/S. Wood Co Parks with a loop using available public lands (municipal wellheads and seasonal snow mobile trails) and ongoing private developments.
- > Parks needs to keep hikers off groomed ski trails.
- > Improve the cross country ski trails in Richfield.
- Connect 80th St/Cty. Hwy. U to sidewalks on Hwy. 54, open trail or sidewalk on N Biron Dr. between dam and 80th.
- Develop ATV/bike trails through more of Wood Co forests. Make them accessible from late spring until end of September. Gate them so no motorized vehicles can harass hunters or game using the forests. It would be nice to see connectivity between some of the trails entering Wood Co in west to areas near Wisconsin Rapids and Marshfield.
- Definitely need more biking and walking trails. La Crosse County and other counties have fantastic trails. Wood County does not. We need more trails in Marshfield!! Also, adding to ATV/UTV trails bring in tourists and money!
- Powers Bluff- Make it like Bruce mound!!
- ▶ I wish I could get from 80th/CTH U to 48th on a trail/sidewalk along Hwy 54.
- Plow and maintain current walking trails during winter months is something that should be being done already. That is why I didn't select if for a priority.
- Connect new developments on south side of Nepco to Nepco Park- there is no pedestrian safety to cross the existing bridge- only way to access the park is by vehicle.



#### COMMENTS FOR QUESTION 14 CONTINUED ON NEXT PAGE

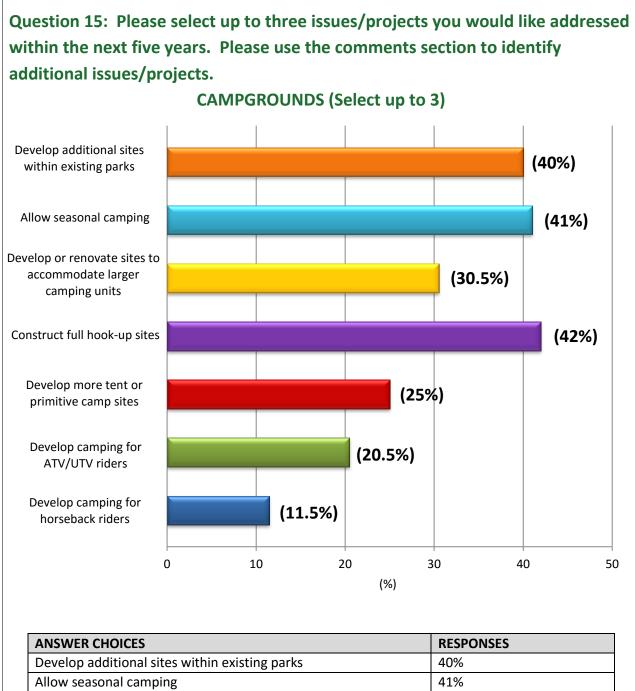
Community Survey Summary / Wood County Parks, Recreation and Open Spaces Plan

Page 15

#### **QUESTION 14 CONTINUED**

#### **Comments**

- > Keep the parks open in the winter for snowshoeing.
- I was at a wedding twice at the shelter at Richfield Park, it was wonderful there. But could be so much more, and available for rental. Just needs a little improvement. But what a beautiful area!
- > It would be really nice if the play equipment was upgraded.
- > Park closed means little, they are used year round.
- > Food Trucks with public notice draw more attention to parks.
- Rentals are a nice idea, but better in coordination with private partnership agreement.
- Improve park shelters not sure that "year round" is needed? What is your demand for this?
- All of the above.
- ATV/UTV trails
- Put the garbage cans back in the parks.
- Do not want off leash dogs, I think they are a law suit waiting to happen. I could see a food vender adding value, but would want them very limited in number and presence as I don't want to be at an amusement park when I'm at a county park.
- Frisbee golf at dexter, update Basketball area at dexter, add covered area at dexter beach for sitting during hot days.
- Would it be possible to utilize parks as an event venue to turn them into destinations?
- > Outside groups may spend their own money towards park improvements if allowed more access.
- Keep the restrooms clean and modern.
- I wish that more trails and nature areas would be open for biking and walking after August 31. The most beautiful time of the year to hike is closed off I presume for hunting purposes.
- Repair and or update existing shelters, beach bathrooms/changing areas, etc. that are now in need of repairs.
- Would LOVE a dog area! Also, just more activities in general- would be willing to pay a fee for additional activities.
- Keep north park open.
- Living across from Powers Bluff, I see many people parked at the gates, walking in to use the park. I believe park usage would increase if this park didn't close so early.
- Allowing private vendors may be a good idea. It may be worth investigating Private/Public partnerships first. Meaning private funding with public (County) personnel involved. I possibility is constructing swimming pools at parks so campers have options if water quality in the lakes or river are suspect.
- > Please make the water available for swimming if possible.
- > Improve/add bathroom facilities at Lake Wazeecha (NE end).
- Improve existing playgrounds.
- If white sands were more fully developed, fenced and fee imposed a rental shack + food could be worth exploring.



Allow seasonal camping	41%
Develop or renovate sites to accommodate larger camping units	30.5%
Construct full hook-up sites	42%
Develop more tent or primitive camp sites	25%
Develop camping for ATV/UTV riders	20.5%
Develop camping for horseback riders	11.5%

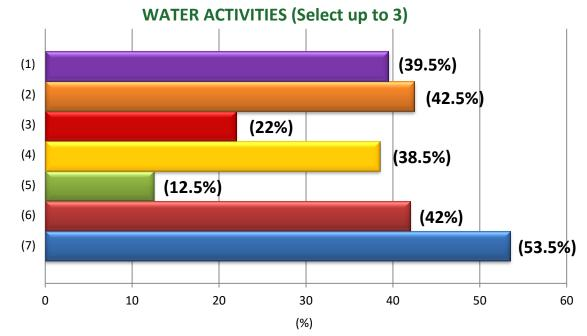
#### COMMENTS FOR QUESTION 15 CONTINUED ON NEXT PAGE

#### **QUESTION 15 CONTINUED**

#### **Comments**

- Maybe add in more for kids at the campground.
- Maintain and upgrade existing.
- Improve existing camping sites with raised and level gravel pads for campers so they are not muddy during wet weather conditions.
- Good as is.
- > I don't participate in either of these, but I understand the need which would be a draw for visitors.
- Easy access ability.
- > Would like to see the bridge at North Wood County improved.
- > Have camping options where the sites have more privacy.
- > Add additional camping sites at South Park to the east of red beach in old existing picnic area.
- More sites, more dollars.
- Connect campgrounds to ATV/UTV trails and routes.
- ➢ No camping for ATV riders.
- > Provide small cabins for people to rent. Make handicap accessible.
- I didn't like changing rustic area west of river road to developed campground. It lost something. (Richfield).
- Don't allow seasonal camping.
- > Plant more privacy vegetation between campsites.
- Please no ATV's at north wood cty park.
- Make camping sites farther apart to allow more privacy from other campers.
- > We love the group site areas at Dexter. Makes for great fun for multiple families.
- Okay as it is.
- Need additional tree trimming in campgrounds for larger campers! Even on main access roads.
- Develop more group area campsites.
- I think current camping options are adequate and affordable at Wazeecha, I have not been to any others in Wood County.
- > Do the projects that will generate the most revenue.
- On county forest land.
- Rustic cabins/tee Pee's for rent.
- Do not increase sites.
- Clark Co has some remote ATV campsites and they are very popular. If we had connectivity to Clark or Jackson Co trails, it may develop into a profitable condition.
- Continue to upgrade and improve bathroom & shower facilities.
- I don't think crowded campgrounds or cramped sites are a draw for more tourists.
- Wood County has wonderful camping facilities.
- > Trim the trees and make pull through for 5th wheels!
- > Would like to see a pool or swimming area at campgrounds and cabins for rentals.
- Hike/Ride/Boat to sites would offer a unique experience to the area since most are up north. There seems to be plenty of space for that activity in the southern portion of Wood County.
- > Allow firewood to be brought in for camping purposes.
- Primitive hike in campsite in county forests.
- Renovate existing sites, flat elevated pads for drainage.
- Camping at Nepco?

Question 16: Please select up to three issues/projects you would like addressed within the next five years. Please use the comments section to identify additional issues/projects.



ANSWER CHOICES	RESPONSES	
(1) Establish "blue ways" or mapped routes for canoes,	39.5%	
kayaks and other watercraft	55.5%	
(2) Develop accessible kayak/canoe launch docks	42.5%	
(3) Improve access to areas of the Wisconsin River to	22%	
alleviate boat traffic on small lakes in the county	2270	
(4) Monitor shoreline erosion and lake depths to ensure		
continued long-term recreational use and water quality of	38.5%	
lakes in county parks		
(5) Work with local ski club/organizations on balancing use	12.5%	
of waterways with Wood County resident use	12.5%	
(6) Work with the Land and Water Conservation		
Department and the Department of Natural Resources to	42%	
monitor and address surface water quality issues of lakes		
adjoining Wood County Parks		
(7) Improve fishing opportunities in area lakes through fish	53.5%	
stocking and habitat improvement	55.570	

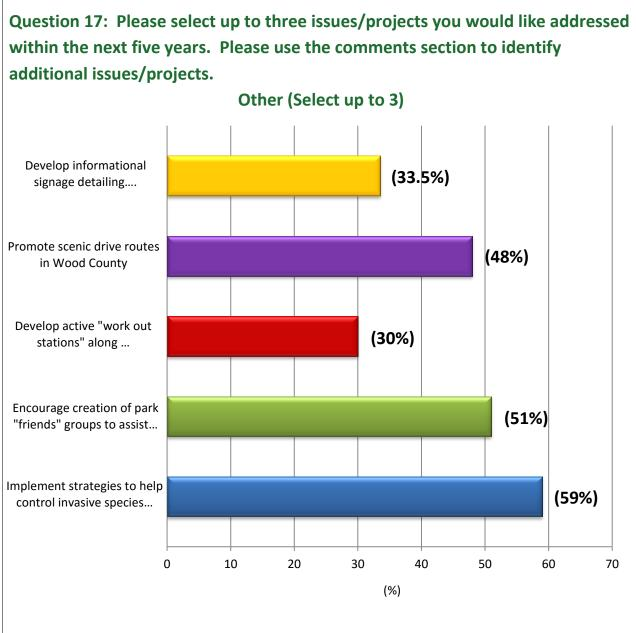
#### COMMENTS FOR QUESTION 16 CONTINUED ON NEXT PAGE

Community Survey Summary / Wood County Parks, Recreation and Open Spaces Plan

#### **QUESTION 16 CONTINUED**

#### Comments

- Keep water clean for swimming (North Park).
- > Have a dredging plan for the lakes like Wazeecha and Nepco.
- > Stop groundwater talk. We are wasting valuable resources on a non-existent perceived problems.
- Research McMillan Marsh reservoir potential for fish stocking. They are not currently deep enough and do not allow high enough oxygen levels for fish to survive. Research ecosystem impact by adding fish to this more-over marsh area.
- Redo the swimming area at North Wood Co Park so it doesn't need to be closed every year because it's unsafe to swim in due to stagnant water and runoff.
- > Habitat is key, though getting people to see and engage with it is crucial too.
- Make Nepco Lake more accessible.
- > It would be nice if water quality at swimming hole could be maintained. I know it's not easy. (Richfield).
- As for monitoring shoreline erosion, you wouldn't have as much erosion if you allowed more than one muskrat trapper in Nepco and Wazeecha.
- ▶ kayaks/canoes can launch anywhere & blueways unnecessary.
- > Develop a permanent home for the local ski team. I see that group as a huge financial benefit to the community and they provide whole family opportunities.
- > Health issues concerning water quality.
- > Establish routes on the Wisconsin River for canoes.
- Improve swimming areas.
- Improving fishing opportunities would be a huge plus! My family often doesn't fish the lakes due to not being able to catch much off of the shoreline- you need a boat. Pan fish are about the only fish we catch on county lakes.
- If water issues can't be controlled in swimming areas due to geese, manure run off, etc.... consider pools for swimming.
- Make more beaches!!!
- > Need more handicap piers for wheelchair users.
- Habitat improvement can be accomplished with little or no fish stocking and the end results could easily be the same with no extra money. i. e. they do not have to be lumped together.
- Swimming area at North Park is stagnant and disgusting. Would like to see an area developed ON the river south of the swinging bridge somewhere.
- Kayak/paddle boat/body board rentals
- > The Aqua Skiers bring a lot of benefit from the ski shows and State Tournament.
- Support and encourage the Aqua Skiers to grow and bring in more revenue from hosting events like their tournament each year, Worlds, other invitational tournaments.
- > To many practices various ski clubs.
- Two comments: 1) The west end of Nepco Lake continues to be largely inaccessible during winter months resulting in much greater fishing pressure on Wazeecha. The loss of this much larger section of Nepko Lake is a great loss to the south Wood Co. area and should be a priority project. 2) Lake Wazeecha is a great resource but is a problem for those who like to kayak and canoe during summer months.....especially weekends....due to ever increasing water sport usage (i.e. water skiing, tubing, wake boards, jet ski's, etc.) Would like to see some work done on making certain times of day "no-wake" times. Possibly before 10 am and after 6 pm? Thank-you.
- Improving the fish habitat should naturally improve fishing opportunities. I would like to see our LWC and DNR and fishing organizations work together and improve the County's waters for better fishing.
- > Clean up Lake Dexter to make it more usable for other than fishing.
- > Habitat improvement on Wisconsin River.
- > Against #3-I use the WI River more than the lakes and the WI River has enough traffic.
- > Do something to promote kids in the water. Regular water slides, water rafts, water fun stuff for them to do.
- Fishing has gone downhill in the last 10 years. Most of the fish in the Wood County lakes are stunted. With the recent land developments on the west side of Nepco, a lot of the natural fish habitat has been destroyed.
- Recognize the huge value that a ski club hosting a major revenue-generating events gives to our area.
- Allow the water ski team to use Wazeecha as it is a great organization for the community members and brings in big dollars with the tournaments.
- Control lake weeds and invasives.
- Clean up beaches and shore frontage (duck, goose feces)
- Clean up the beaches to be usable again!!
- > Look for farm runoff that is contributing to ecoli related beach closures.
- It'd be nice to see an ordinance specifically prohibiting jet skis on Wazeecha. Given the max width of the lake it is nearly impossible to operate one with wake when there are no other boats on the lake...let alone when there are other boats/jet skis. Also, maybe signing the lake to indicate the desired max. number of tubers/skiers. It is a small lake and gets congested quickly.



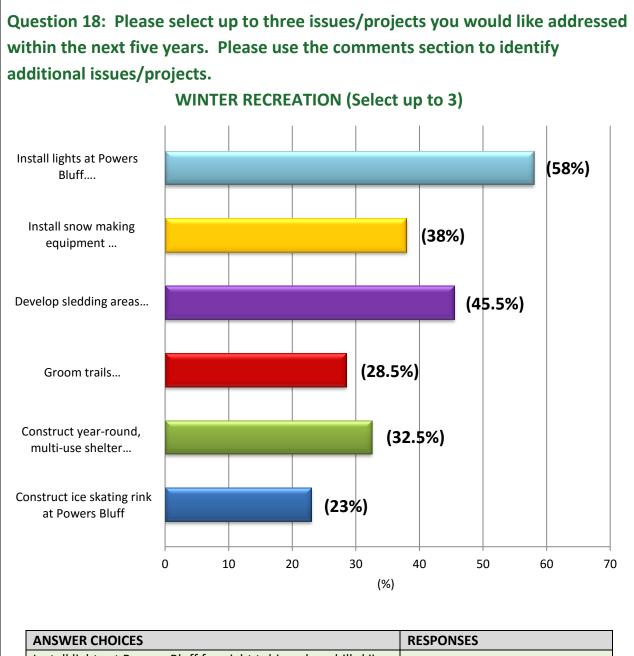
ANSWER CHOICES	RESPONSES
Develop informational signage detailing the history of the parks	33.5%
Promote scenic drive routes in Wood County	48%
Develop active "work out stations" along existing trails	30%
Encourage creation of park "friends" groups to assist in funding and maintaining the parks	51%
Implement strategies to help control invasive species on both land and water in county parks	59%

#### COMMENTS FOR QUESTION 17 CONTINUED ON NEXT PAGE

#### **QUESTION 17 CONTINUED**

#### **Comments**

- Build single track mountain bike trails.
- > It would be great if at least one of the parks had a playground like Grove School.
- > Promote scenic walking/biking/ATV trails! Again controlling invasive species.
- > ATV/UTV trail in county forest.
- Better signs directing people to the local parks. Every year my home is treated as an information station, which I'm not.
- My reservation is that people get carried away with "development": widening trails formed by kids' feet, buildings, obtrusive signs. It's a park, not a shopping mall.
- > They're all so good!
- I have been in parks where memorial benches exist to overlook scenic areas a nice tribute and addition.
- Beaches! For people to pull boats and other water craft up to.
- Watch and get rid of BUCKTHORN.
- Wazeecha's zebra mussels are really bad.
- Wood Co offers a lot of forest to hunters and wildlife viewers. It would be terrific to have Wood Co Forest partner with conservation organizations to develop atv/bike trails, conduct habitat improvements that target deer, turkey, partridge and ducks. There are 2.0 Million less hunters in the USA today than there were in 2005, however the number of atv/utv users continue to climb. If we make our forests and parks more attractive to these groups, the number of users would increase significantly. Elk are just on the fringe of Wood County in both Jackson and Clark Co. If somehow elk could be drawn into Wood Co forest, wildlife viewers would also increase significantly.
- better publicity of parks and what they have to offer.
- > Powers bluff signs should include how land was obtained.
- > Add garbage cans so park users are encouraged to not litter.
- The Boy Scouts could be a good partner for some of these programs. As well as Healthy People Wood County.



ANSWER CHOICES	RESPUNSES
Install lights at Powers Bluff for night tubing, downhill skiing and snowboarding	58%
Install snow making equipment at Powers Bluff to increase length of season	38%
Develop sledding areas within the parks	45.5%
Groom trails for fat tire biking and/or snowshoeing	28.5%
Construct year-round, multi-use shelter building at Powers Bluff at the bottom of the hill	32.5%
Construct ice skating rink at Powers Bluff	23%

#### COMMENTS FOR QUESTION 18 CONTINUED ON NEXT PAGE

#### **QUESTION 18 CONTINUED**

#### **Comments**

- Groom trails for walking and running in winter.
- > Groom the trails around Wazeecha, recreational rental of snow shoes- host events.
- Safety at Powers Bluff needs to be improved. Control tubing hills better so people are landing on each other and also 'fix' the 2 runs so they don't combine into 1 at the end too many collisions.
- All are good ideas.
- > The Bluff should be snowy not just ice, if that is improved then lights could be installed.
- We need lights too, Copy Bruce Mound (Clark CO).
- > Maybe not an ice skating rink at Powers Bluff but at another park possibly.
- Powers Bluff has so much value to the County, but lights on the tubing hill may deter from the beauty of the park. Extend the season by making snow instead.
- Snowshoe trails don't have to be groomed, just marked and keep motorized traffic off of them for safety
- Improve xc ski trails.
- Improve ski lodge first.
- All of these would really increase this parks usage and bring people from outside the area to the park. A ton of potential to develop this park with the land increase.
- Build an observation tower at powers bluff
- > Grooming single-track unnecessary & would require some reroutes to accommodate equipment.
- More trails for x-country skiing
- Create a tubing hill at wazeecha park
- I wouldn't like to lose the "old-time" shelter the ambience and history, so kids have some connection to what went before. I don't want to over-develop and lose the natural feel and beauty.
- None of the above.
- All of the above.
- Have park open for hiking all year. Opening in May at P.B. many wild flowers & plants are already up & blooming I know we should walk in but some people can't walk that far and enjoy to just look.
- > This place is too far away, I think enough has been spent.
- Go big! Create something unique. Like a luge run!
- With any expansion of the winter recreation at Powers Bluff, please consider the associated (year round) maintenance needed as an ongoing expense.
- > Leave more parks open for winter use (snowshoeing and skiing).
- Rinks should be in every park, boards on the ones near town so you can play hockey. Cheap and easy.
- Powers bluff can be so much more with a little help. Snowboarding skiing I think will bring more people. But you need the snow.

#### Wood County Parks & Forestry Open Spaces Plan Survey

#### Parks and Forestry Usage

- 1.) Are you currently a Wood County, Wisconsin resident? \_\_\_Yes \_\_\_No
- 2.) What is your current age? \_\_\_under 20 \_\_\_20-34 \_\_\_35-49 \_\_\_50-64



\_\_\_65 and above

3.) How were you made aware of this survey?	
---	--

- \_\_\_I received a post card in the mail
- \_\_Radio
- \_\_\_Wood County Website
- \_\_Email
- \_\_\_Facebook
- \_\_Local Newspaper
- \_\_Other: \_\_\_\_\_
- 4.) During the months of **December**, **2016 May**, **2017** (Winter/Spring), which parks and forestry areas did you visit? (Check all that apply)

South Park (Wazeecha)	North Park	Dexter Park	Powers Bluff
Richfield 360	Hwy 54 ATV Area	Public Rifle Range	Wood County Forests
Snowmobile Trails	Nерсо	I did not visit any	
Other:			

- During your December, 2016 May, 2017 (Winter/Spring) visit, what facility/activity did you participate in: (check all that apply)

camping	<pre>ice fishing</pre>	snowmobilinghiking	
snow shoeing	<pre>cross country skiing</pre>	downhill skiing/boardsnow tubin	ng
community event	<pre>private event/party</pre>	ATV/UTV ridinghunting/tr	apping
biking	<pre>target shooting</pre>	nature observing/sightseeing	
other (please	specify)		_

\_\_\_\_\_ I did not participate in any of these activities.

6.) During the months of June, 2017 – November, 2017 (Summer/Fall), which parks and forestry areas did you visit? (check all that apply)

South Park	North Park	Dexter Park	Powers Bluff
(Wazeecha)			
Richfield 360	Hwy 54 ATV/UTV	AreaPublic Rifle Ra	ingeWood County Forests
Nepco	I did not visit any	Other:	

7.) During your June, 2017- November, 2017 (Summer/Fall) visit, what facility/activity did you participate in: (check all that apply)

walking/running/ hiking	biking	motor boating				
disc golf	fishing	hunting/trapping				
picnicking/cookout	playgrounds	community event				
<pre>nature observing,     sightseeing</pre>	kayak, paddleboard, canoeing	ATV/UTV riding				
I did not participate in any of these activities.						
	hiking disc golf picnicking/cookout nature observing, sightseeing	hiking disc golffishing picnicking/cookoutplaygrounds nature observing,kayak, paddleboard, sightseeing canoeing				

8.) How would you rate your overall experience in these parks and forestry areas:

<pre>very good</pre>	good	average	poor	no opinion
If poor, please explair	າ:			

#### Value of Parks and Forestry Areas

9.) Please indicate your sense of the value parks, trails, and outdoor recreation hold for the residents and visitors of Wood County.

 Wholesome and fun recreation areas, and park facilities, that provide family activities.

 \_\_high value
 \_\_about average
 \_low value
 \_\_no opinion

 Strengthening the community image and creating a sense of place.

\_\_high value \_\_about average \_\_low value \_\_no opinion

The opportunity for physical exercise, social and emotional development.

\_\_high value \_\_about average \_\_low value \_\_no opinion

Parks and Forestry properties protect valuable environmental resources and public open spaces.

\_\_high value \_\_about average \_\_low value \_\_no opinion

Stimulates the local economy by attracting tourists, vacationers and outdoor recreation enthusiasts. \_\_\_\_\_high value \_\_\_\_about average \_\_\_\_low value \_\_\_\_\_no opinion

10.)Following is a list of statements regarding parks, recreation, and open spaces in Wood County. What is your opinion?

Parks, recreation, and open spaces:

Improve the quality of life in Wood County.\_\_Agree\_\_Disagree\_\_No Opinion

Increase the value of private properties.

\_\_Agree \_\_Disagree \_\_No Opinion

Play an important part in the decision of families to move to, or remain in, Wood County.
\_\_Agree \_\_\_Disagree \_\_\_No Opinion

Play an important part in the decision of businesses to move to, or remain in, Wood County.
\_\_Agree \_\_\_\_Disagree \_\_\_\_No Opinion

#### **Funding Parks and Forestry**

11.) Currently, the Wood County Parks and Forestry Department is funded with a combination of: user fees, timber sales, grants, and tax levy dollars from property and sales tax. If you could decide, how much of your local tax dollars would go towards maintaining the parks and forestry areas in Wood County every year?

\_\_\$0 (no tax levy dollars) \_\_\$50 \_\_\$100 \_\_\$150 \_\_\$200

12.) In your opinion, how should *future* operating cost **increases** be paid for? (check all that apply)

\_\_Increase existing user fees (camping, skiing, tubing, etc.)

\_\_\_Initiate new user fees (disc golf, single track bike trails, etc.)

\_\_\_\_Develop entrance fee for parks (e.g. state park vehicle stickers)

\_\_\_Reduce/eliminate services and/or activities

\_\_Increase percent of tax levy received

\_\_Other:\_\_\_\_\_

#### **Future Project Planning**

Please select up to 3 issues/projects that you would like addressed within the next 5 years. Please use the comments section to identify additional issues/projects.

13.)Trails (Select up to 3)

\_\_Improve existing walking/biking trails

\_\_\_Create more walking/biking trails in County Parks

\_\_\_Connect County Parks with other walking/biking trails

\_\_Create more ATV/UTV trails and routes in Wood County

\_\_Create more nature and cultural interpretive trails

\_\_Create horseback riding trails

\_\_\_Plow and maintain current walking trails during winter months

Comments:\_\_\_\_\_

14.) Day Use (Select up to 3)

\_\_\_Continue addressing accessibility issues in all park facilities and areas

\_\_\_Construct, maintain, or improve park shelters to accommodate seasonal and year round use

by County residents for private or community events

\_\_\_Have more flexible open and close dates of the parks depending on weather

\_\_\_Consider providing equipment rentals (kayak, paddleboards, frisbee discs, bicycles, etc.)

\_\_\_\_Develop dog parks or off leash areas within existing parks

\_\_\_\_Allow private vendors in the parks for the purpose of selling food and beverages

Comments:\_\_\_\_\_

15.) Campgrounds (Select up to 3)

\_\_\_Develop additional sites within existing parks

\_\_Allow seasonal camping

\_\_\_Develop or renovate sites to accommodate larger camping units

\_\_\_Construct full hookup sites (water, sewer, electric)

\_\_\_Develop more group sites

\_\_\_Develop more tent or primitive camp sites

\_\_\_Develop camping for ATV/UTV riders

\_\_\_Develop camping for horseback riders

Comments:\_\_\_\_\_

Water Activities (Select up to 3)

\_\_\_Establish "blue ways" or mapped routes for canoes, kayaks, and other water craft

\_\_\_\_Develop accessible kayak/canoe launch docks

\_\_Improve access to areas of Wisconsin River to alleviate boat traffic on small lakes in the County

\_\_\_Monitor shoreline erosion and lake depths to ensure continued long-term recreational use and water quality of lakes in County Parks

\_\_\_Work with local ski club/organizations on balancing use of waterways with Wood County resident use

\_\_\_Work with Land and Water Conservation Department, and DNR, to monitor and address surface water quality issues of lakes adjoining Wood County Parks.

\_\_Improve fishing opportunities in area lakes through fish habitat improvement and stocking

Comments:\_\_\_\_\_

16.) Winter Recreation (Select up to 3)

\_\_Install lights at Powers Bluff for night tubing and skiing

\_\_Install snow making equipment at Powers Bluff to increase length of season

\_\_\_Develop sledding areas within parks

\_\_Groom trails for fat tire biking and/or snow shoeing

\_\_\_Construct year-round, multi-use shelter building at Powers Bluff at the bottom of the hill

\_\_\_Construct ice skating rink at Powers Bluff

Comments:\_\_\_\_\_

17.) Other (Select up to 3)

\_\_\_\_Develop informational signage detailing the history of the parks

\_\_\_Promote scenic drive routes in Wood County

\_\_\_\_Develop active "workout stations" along existing trails

\_\_\_ Encourage creation of park "friends" groups to assist in funding and maintaining parks

\_\_\_\_ Implement strategies to help control invasive species on both land and water in County Parks

Comments:\_\_\_\_\_

Thank you for taking the time to complete this survey. Public input sessions will be scheduled soon. Please check our website or our Facebook page for updates.

As a token of our appreciation, we are entering those who complete this survey into a raffle to win a \$50 Parks & Forestry gift Certificate which can be used for camping, boat launch, hiking/ski trails, shelter reservations and Powers Bluff Recreation area.

If you would like to be entered into the prize drawing, please enter your name and preferred contact method in the space(s) below. If you provide your contact information, <u>it will not be associated with your response to the survey</u>. Your responses will remain anonymous.

Name:
Street Address:
City:
State:
Zip:
Phone:
Email:

Return completed survey to: Wood County Parks & Forestry 111 W. Jackson Street Wisconsin Rapids, WI 54495 OR

Scan and email to parks@co.wood.wi.us

Thank you for your participation!

The Wood County Department of Planning and Zoning along with the Parks and Forestry Department would like to thank all who participated in the planning process.





#### Wood County Department of Planning and Zoning

400 Market Street P.O. Box 8095 Wisconsin Rapids, WI 54495-8095

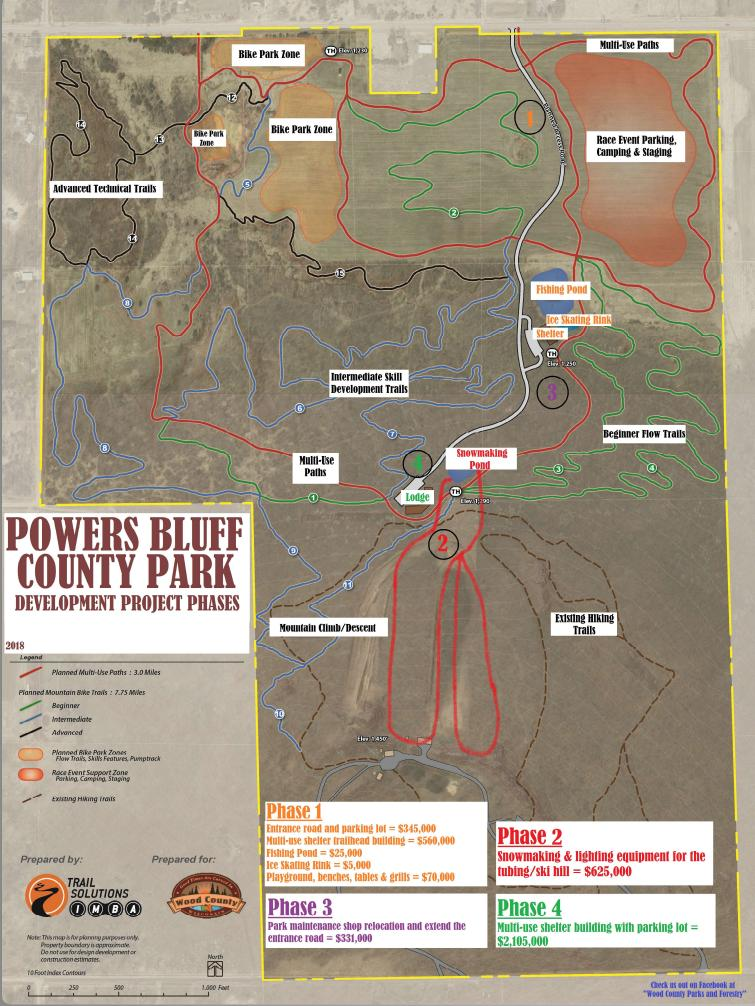
https://www.co.wood.wi.us/Departments/PZ/ (715) 421-8466

Wood County Parks and Forestry Department River Block Building 111 W. Jackson Street Wisconsin Rapids, WI 54495

https://www.co.wood.wi.us/Departments/Parks/ (715) 421-8422



#### Powers Bluff County Park Concept Plan



Would you like to help us with this project? Visit our website for more information! https://www.co.wood.wi.us/Departments/Parks/PowersBluitDevelopment.aspx

#### Powers Bluff Development Project

#### **Cost Estimates**

Phase	1
Construction of 1800 foot entrance road	\$270,000
80 stall parking lot	\$75,000
3,000 sq. ft. trail head shelter building	\$450,000
Building site work	\$30,000
Utilities	\$50,000
Building Design/Engineering	\$30,000
Fishing pond construction	\$25,000
Ice skating rink	\$5,000
Playground and site amenities	\$70,000
Total	\$1,000,000

Phas	se 2
Extend 3 phase electric to base of hill	\$50,000
Dig pond for snow making near base of hill	\$25,000
Install Snowmaking Equipment	\$450,000
Install lights on tubing/skiing hills	\$100,000
Total	\$625,000

Pha	se 3
Extend entrance road to base of tube/ski hill	\$181,000
Relocate maintenance shop to base of hill	\$150,000
Total	\$331,000

Phase	2 4
Construct shelter building at base of hill	\$1,700,000
Construct 150 stall parking lot	\$405,000
Total	\$2,105,000

Grand Total	<u>\$4,061,000</u>

#### **Recommended Trail Construction Phasing Approach**

<u>Phase</u>	Trail Segment	Length ft (miles)	Estimated Contractor Cost
1	Multi-use trail	15,576 (2.95)	\$233,640 - \$311,520
1	Beginner 1	1,500 (.28)	\$9,000 - \$10,000
1	Beginner 2	3,825 (.72)	\$22,950 – \$30,600
1	Beginner 3	3,325 (.63)	\$23,275 – \$33,250
1	Intermediate 6	5250 (.99)	\$42,000 - \$52,500
1	Intermediate 8	4,825 (.91)	\$38,600 – \$48,250
Phase 1 Total		6.48 miles	\$369,465 - \$486,120
2	Beginner 4	5,650 (1.07)	\$39,550 - \$56,500
2	Intermediate 5	4,375 (.83)	\$43,750 - \$52,500
2	Intermediate 7	1,025 (.19)	\$10,250 - \$12,300
2	Intermediate 9	1,600 (.30)	\$12,800 - \$16,000
2	Intermediate 10	725 (.14)	\$5,800 - \$7,250
2	Intermediate 11	1,625 (.31)	\$16,250 – \$22,750
2	Advance/Expert 15	2,350 (.45)	\$18,800 - \$23,500
Phase 2 Total		3.29 miles	\$147,200 - \$190,800
3	Advanced 12	675 (.13)	\$6,750 – \$9,450
3	Advanced 13	375 (.04)	\$3,000 - \$3,750
3	Advanced 14	3,725 (.71)	\$29,800 – \$37,250
Phase 3 Total		.88 miles	\$39,550 - \$50,450

Grand Total

<u>10.65 miles</u>

\$556,215 - \$727,370



#### Municipal Park and Recreation Facilities

U	2
č	١
Ŀ	ł
Δ	
-	ġ
2	1
ř	1
-	•
E	
Z	4
-	1
~	2
P	l
	)
r	
Ē	
C	)
Z	
5	
~	•
1	١
>	1
C L	

Weslan Park Grassmere Dr.	e Dr. Community Park	2.5	1 developed play area, 2 picnic tables, softball field, tennis court, volleyball court, basketball court, horseshoe pit.	Fair, except for one merry-go-round that is old. Merry-go-round will be removed in the summer of 2011 and will not be replaced.	Accessible.
TOWN OF SENECA					

Town of Seneca Park	СТН Q	Community Park	4.0	Baseball field, volleyball court, 6 picnic tables, open shelter, restrooms.	Baseball infield was redone in 2000. Volleyball court was installed in 1998. Bathrooms are pit toilets. The shelter house has electricity.	All facilities conform with ADA regulations.

# VILLAGE OF PORT EDWARDS

VILLAGE OF PORT EDWARDS						
Edward-Alexander Memorial Park	2nd St. and Morrill Ave.	Community Park	2.6	Developed play area, tennis court, 12 picnic tables, 2 cooking grills, open shelter, enclosed shelter w/ kitchen, restrooms, swimming pool, toddler pool, 1 bathhouse, horseshoe pits. Existing playground equipment includes adult and tot swings, teeter-tooter, horizontal ladder and hobby horse swings.	Enclosed shelter with kitchen facilities and restrooms was constructed in 1995. Some play equipment was removed and the remaining playground equipment was all altered to meet U.S. Consumer Product Safety Commission guidelines in 1995.	The open and enclosed shelter houses with kitchen and restroom facilities conform with ADA regulations. Not all the playground equipment is handicapped accessible at this time.
North Park	4th Street	Community Park	1.4	Developed play area, softball field, basketball court, 6 pionic tables, 2 cooking grills, and horseshoe pits. Existing playground equipment includes adult and tot swings, horizontal ladder, hobby horse swings and small slide.	Some playground equipment was removed and the remaining playground equipment was altered to meet U.S. Consumer Product Safety Commission guidelines in 1995.	Not all playground equipment is handicapped accessible at this time.
Ripple Creek Park	Verbunker Ave & 7th St.	Community Park	28.5	Developed play area, tot lot, 2 softball fields, 2 tennis courts, volleyball court, basketball court, walking path, 12 picnic tables, 4 cooking grills, open shelter, restrooms, ice rink, warming house, toboggan/sledding hill, horseshee pits. Developed play area consists of adult and tot area consists of adult and tot swings, hobby horse swings and a variety of wood play equipment.	The wooden play structures are in poor condition.	The warming house with restrooms and the open shelter conform with ADA regulations. All playground equipment will be handicapped accessible as part of the park expansion project.

Park Court Lane Park	Jefferson St. & Park Court lane	Community Park	0.65	Developed play area, 2 picnic tables. Existing playground equipment includes adult and tot swings, hobby horse swings, teeter-totter, arch climber and merry-go-round.	Some playground equipment was removed for safety reasons and the remaining playground equipment was altered to met U.S. Consumer Product Safety Commission guidelines in 1995.	Not all the play equipment is handicapped accessible at this time.
TOWN OF MARSHFIELD						
Old Township Landfill	Abandoned landfill - West of Stadt Rd.	Special Purpose Park	16	Site is in natural state.	Site is in natural state.	Accessibility limited due to natural state of property.
TOWN OF REMINGTON						
Community Park	STH 80, Babcock	Community Park	3.0	Developed play area, 3 picnic tables, restrooms, cooking grill.	Good Condition. A new play station was installed in 2000, as well as tires in the play area.	Completely accessible for the handicapped.
Babcock Park and Playground	1596 STH 80, Babcock	Community Park		Play equipment, basketball court, 2 picnic tables, 1 open shelter, 1 restroom	Excellent condition. Playground equipment new in 2009 and 2010.	Currently have a handicap picnic table on a concrete slab. In future would like to pave an approach to the picnic table and a ramp to the open shelter.
Babcock Ball Diamond	STH 80, Babcock	Ball Field		1 baseball field, 1 picnic table, 2 open shelters (dugouts), 2 sets of bleachers, 2 benches,1 restroom.	Excellent. All new in 2000.	All facilities are accessible.
TOWN OF ROCK						
Lindsey Park	8413 County Rd V.	Community Park	1.5	Play equipment, 1 picnic table, 1 cooking grill, 1 open shelter, restroom facilities, and a veterans memorial	Very good condition	No data provided.
TOWN OF RUDOLPH						
Rudolph Boat Landing	River Rd.	Boat Landing		No data provided.	No data provided.	No data provided.

ARPIN	
OF	
GE	
LLA	
Z	

Kandy Kane Park	Main St.	Community Park	6.0	Play Equipment, lighted softball field, tennis court, volleyball court, basketball court, 8 picnic tables, 6 cooking grills, 1 open shelter, 1 enclosed shelter, restroom facilities, concession stand, horseshoe pits, sand box, PVC pipe climber.	Excellent.	Shelter house and restrooms are handicapped accessible.
VILLAGE OF AUBURNDALE						
Village of Auburndale Park	Park Ave.	Community Park	19.0	Developed play area, 2 softball fields (one lighted), tennis court, volleyball court, basketball court, picnic tables, open shelter,	The park is well kept and in good condition.	Park area is generally accessible to persons with disabilities. Parking lot is gravel.

							7
Fark area is generally accessible	to persons with disabilities.	Parking lot is gravel.					
THE PARK IS WELL KEPL ALLU IN BOOU	condition.						
Developed play area, 2 solutall	fields (one lighted), tennis court,	volleyball court, basketball court,	picnic tables, open shelter,	enclosed shelter, kitchen	facilities, restroom facilities,	concession stand.	
19.0							
Communy	Park						
Fark Ave.							
VIIIAGE OI AUDULIIUAIE FAIK							

## VILLAGE OF BIRON

Biron Park	S. Biron Dr.	Community Park	2.5	Developed play area, baseball field, tennis court, volleyball court, 2 ½ basketball courts, 2 picnic tables, drinking fountain, ice rink.	The park is in good condition. Playground equipment needs a little work but will be fixed in the fall of 2011.	Conforms to ADA except some playground equipment is probably not accessible.

## VILLAGE OF HEWITT

Hewitt Village Park	7688 McLean Dr.	Community Park	2.45	1 small ball diamond, 2 basketball courts, 2 enclosed shelters, play equipment, volleyball court, kitchen facilities, restrooms, parking for 40 vehicles.	Park is well maintained.	All buildings currently meet accessibility requirements.
Yellowstone Recreation Park	Yellowstone Dr.	Community Park	17.85	2 ball diamonds, 2 volleyball courts, play equipment, enclosed concession building (includes kitchen, restrooms, storage area), picnic shelter, parking for 200, bicycle/pedestrian trials, trail head for Hewitt-Marsh Trail.	Park facilities are very new, and well- maintained.	All buildings currently meet accessibility requirements.
Draxler Land (privately owned)	Northeast of Wastewater Treatment Facility	Special Purpose Park	16.00	Portions of property are designated for Hewitt-Marsh Trail and unpaved recreational trail.	Trails are maintained as needed.	Accessibility limited due to non- paved trail surfaces.

Hewitt Lagoons	Southeast of Wastewater Treatment Facility	Special Purpose Park	10.43	Site is in natural state with unpaved recreational trails.	Trails are cleared as necessary.	Accessibility limited due to non- paved trail surfaces.
Hewitt Natural Area	East of Wastewater Treatment Facility	Special Purpose Park	19.42	Site is in natural state with unpaved recreational trails.	Trails are cleared as necessary.	Accessibility limited due to non- paved trail surfaces.
VILLAGE OF MILLADORE						
Village of Milladore Park	722 Bradley Ave.	Community Park	13.94	Developed play area, lighted softball field, temis court, 2 volleyball courts, basketball court, band shell, 24 picnic tables, 6 cooking grills, 2 open shelters, 1 enclosed shelter with kitchen facilities, restrooms, concession stand, horseshoe pits	The softball field and volleyball courts are in good condition.	The restroom facilities at the park are ADA compliant.
VILLAGE OF RUDOLPH						
Rudolph Community Park	1557 Park St.	Community Park	13.0	Developed play area, 2 softball fields, baseball field, 1 lighted ball field, 2 tennis courts, 3 volleyball courts, walking path, 25 picnic tables, open shelter, restrooms, concession stand	The facilities are in excellent condition, very clean.	No data provided.
VILLAGE OF VESPER						
Cameron Park	5032 Benson Av.	Community Park	2.0	Developed play area, 6 picnic tables, 1 cooking grill, enclosed shelter, restrooms.	Excellent. Well maintained.	Buildings conform with ADA regulations.
Vesper Recreation Area	стн нн	Park	17.0	Developed play area, 2 softball fields (1 lighted), 2 tennis courts, 3 volleyball courts, 1 basketball court, 1 walking path, 12 picnic tables, 1 open shelter, 2 restroom facilities, concession stand, gazebo, Master Gardener Gardens.	Excellent. Well maintained.	Building and facilities conform with ADA regulations.

Riverside Park	STH 73	Community Park	Play equipment, 2 softball fields, volleyball court, band shell, 36 picnic tables, 4 cooking grills, 2 open shelters, 2 restroom facilities, fishing pier, 2 horseshoe pits boat landing. Fishing is also allowed along the riverbank.	Excellent. Municipal crews responsible for grass cutting and park maintenance.	Park shelters are fully accessible.
Market Street Recreation Area	Market St.	Community Park	Developed play area, 3 baseball fields, 2 tennis courts, 1 volleyball court, 2 basketball courts, 2 restroom facilities, 2 swimming pools, bathhouse, ice rink, warming house, water slide, batting cage, pitching machine.	Excellent. City crews keep the grass cut continuously on baseball diamonds. Swimming pool operations are closely monitored by a recreation director and city crews.	Ice-skating warming house and swimming pool bathhouse are both accessible.
Boat landing	Point Basse. Av.	Special Purpose	4 picnic tables, 2 restrooms, fishing pier, boat landing.	Excellent. Park area maintained by city crews.	Boat landing accessible.
CITY OF PITTSVILLE					

**CITY OF NEKOOSA** 

Į

Riverside Park	5359 Forest Av.	Community	26.0	Developed play area,	Park is well maintained.	No data provided.
		Park		basebalí/softball field, tennis		4
				court, volleyball court, basketball		
				court, picnic tables, cooking		
				grills, open shelters, restroom		
				facilities, concession stand.		

\*From 2011 Parks, Recreation and Open Spaces Plan



#### 2019-2023 Wood County Parks and Forestry CIP

WOOD COUNT	NTY PARKS & F	WOOD COUNTY PARKS & FORESTRY DEPARTMENT	RTMENT		
	2019	2020	2021	2022	2023
21-19-001 FOREST ADM. VEHICLE REPLACEMENT	\$30,000.00				
21-19-002 NORTH PARK WOOD SHED	\$20,000.00				
21-19-003 SP- WILLOW RUN TOILET REMODEL	\$7,000.00				
21-19-004 SOUTH PARK CAMPGROUND EXPANSION**	\$200,000.00				
21-19-005 WHITE BEACH REMODEL**	\$125,000.00				
21-19-006 PB TRAIL CONSTRUCTION	\$5,000.00				
21-20-001 PB ENTRANCE ROAD AND OPEN SHELTER**		\$1,000,000.00			
21-21-001 NORTH PARK OPEN SHELTER**			\$200,000.00		
21-21-002 NORTH PARK LOWER DAM REPAIRS**			\$400,000.00		
21-21-003 NEPCO WALK TRAIL AND RIP-RAP REPAIRS			\$35,000.00		
21-22-001 FLEET VEHICLE REPLACEMENT				\$35,000.00	
21-22-002 DEXTER TRAIL IMPROVEMENTS				\$25,000.00	
21-22-003 SINGLE AXEL DUMP TRUCK REPLACEMENT				\$35,000.00	
21-22-004 PB- SNOW MAKING EQUIPMENT				\$400,000.00	
21-22-005 D3 CAT REPLACEMENT				\$40,000.00	
21-22-006 SOUTH PARK TRAIL PAVING**				\$100,000.00	
21-23-001 PLAYGROUND REPLACEMENT					\$75,000.00
21-23-002 SP- 3RD LOOP RESTROOM REPLACEMENT					\$35,000.00
21-23-003 POWERS BLUFF MAINTENANCE SHOP					\$100,000.00
	\$387,000.00	\$1,000,000.00	\$635,000.00	\$635,000.00	\$210,000.00
STATE AID FUNDING**	\$162,500.00	\$500,000.00	\$300,000.00	\$50,000.00	\$100,000.00
NET TAX LEVY	\$224,500.00	\$500,000.00	\$335,000.00	\$585,000.00	\$110,000.00

2019-2023 - 5 YEAR CAPITAL IMPROVEMENT PLAN (PROPOSED)



#### **Development Standards for Park and Recreation Facilities**

	DEVELO	PMENT STAN	IDARDS FOR	PARK AND RE		LITIES
Туре:	Service:	Size:	Service Area:	Population Served:	Location:	Typical Facilities:
Playground	Local neighborhood	1.5 acres preferred	1/4 mile or less	500 - 1,000 persons	High-density neighborhood where typical private yards are small.	Play apparatus with complete fencing, basketball courts, junior softball diamond, ice rink, craft area, hard surface play area, drinking fountain, and play area. Optional facilities include picnic grills, tables and restrooms.
Neighborhood Parks	Local neighborhood	10-15 acres or 3.0 acres/1000 pop.	1/2 mile or as limited by geographic barriers.	3,500 - 5,000 persons	Preferably adjacent to elementary schools or near the center of the neighborhood.	In addition to the playground facilities listed above, a neighborhood park should include a softball diamond (lighting optional), baseball diamond (optional), lighted skating rink, lighted hockey rink, two tennis courts, picnic area, service building and parking.
Community Park	Local Community	25 acres or more or 4.0 acres/1000 pop.	1 1/2 - 2 miles	8,000 - 10,000 persons	Preferably near the center of 3 to 5 neighborhoods or selected because of notable natural features, such as topography, trees or water.	Included are all neighborhood park facilities plus two softball diamonds, one baseball diamond, four tennis courts, two horseshoe pits, two hard surfaced play areas, one multi-purpose shelter building, parking and special facilities as site and programs dictate, including archery, boat ramp, swimming, bandshell and large picnic shelter.
Special Purpose Park	Whole Community	Varies depending on size of the community and land available.	Whole community.	No specific standard.	Wherever appropriate sites can be acquired.	Golf courses, athletic fields, swimming pools, greenways, historic sites, archaeological sites, conservancy areas and floodplains.
County Park	Whole County	200 acres or more 5 - 10 acres/1000 pop.	Whole county	No specific standard.	Wherever appropriate sites can be acquired.	Playgrounds, sports fields, paved courts, multiple-use court, picnic areas, open area for special events, amphitheater, natural area, off-street parking, camping, clubhouse/recreation center, and maintenance building.



#### Outdoor Recreation Grant Programs Administered by the WDNR

#### **Outdoor Recreation Grant Programs Administered by the WWDR:**

#### All Terrain Vehicle Trails

#### Section 23.33, Wis. Stats.; Ch. NR 64, Wis. Admin. Code

Counties, cities, villages, and towns are eligible for up to 100% (including \$ per mile caps) of the costs of maintenance, development, rehabilitation, insurance, and acquisition of ATV trails and intensive use areas. Applications are due to the DNR by April 15 each year. For the 2010-11 fiscal year, over \$3.4 million was available for eligible projects through ATV registration funds and motor fuel tax funds.

#### **ATV Enforcement Patrol**

#### Section 23.33 (9), Wis. Stats.; s. NR 64.15, Wis. Admin. Code

County Sheriff Departments are eligible for up to 100% of their net costs (salaries, fringe benefits, travel, materials, supplies, etc.) associated with all-terrain vehicle patrols and enforcement. A county must file a Notice of Intent to Patrol form with the DNR on or before July 1 of each year. Claim forms shall be filed with the DNR on or before September 1. For the 2010-11 fiscal year, \$500,000 was available.

#### **County Conservation Aids**

#### Section 23.09 (12), Wis. Stats.; Ch. NR 50, Wis. Admin. Code

Counties or recognized Indian tribes are eligible for 50% of the costs of carrying out fish or wildlife management projects that enhance fish and wildlife habitat or relate to hunter/angler facilities. Applications are submitted throughout the year until funding is depleted. For the 2012-13 fiscal year, \$297,000 is available.

#### Federal Aid in Sport Fish Restoration

16 U.S.C. 777-777k, 64 Stat. 430 (also known as Federal Aid in Sport Fish Restoration Act) The DNR prioritizes fisheries related projects (sport fish restoration, boating access, fishing piers) to identify projects eligible for a 75% cost share; the DNR sometimes negotiates contracts and develops use agreements with counties, villages, and towns for use of this funding for construction of boat landings and fishing piers. The amount of funding available varies depending upon excise tax revenue from fishing equipment sales and the federal gas tax.

### Knowles-Nelson Stewardship Local Assistance Programs: Acquisition and Development of Local Parks

#### Section 23.09(20), Wis. Stats.; Ch. NR 51, subchapter XII, Wis. Admin. Code Qualified towns, villages, cities, counties, Indian tribes, and nonprofit conservation organizations as defined under s. 23.096, Wis. Stats., are eligible for up to 50% of the costs of acquisition of land or conservation easements and development of facilities for public park and

recreation areas used for nature-based outdoor recreation purposes. Applications are due to the DNR by May 1 of each year. For the 2011-12 fiscal year, \$8.0 million was available for eligible projects.

#### Knowles-Nelson Stewardship Local Assistance Programs: Acquisition of Development Rights

Section 23.09(20m), Wis. Stats.; Ch. NR 51, subchapter XV, Wis. Admin. Code Qualified towns, villages, cities, counties, Indian tribes, and nonprofit conservation organizations as defined under s. 23.096, Wis. Stats., are eligible for up to 50% of the costs to acquire development rights (conservation easements) in areas where restrictions on residential, industrial, or commercial development would provide or enhance nature-based outdoor recreation. Applications are due to the DNR by May 1 of each year. For the 2012-13 fiscal year, \$800,000 is available for eligible projects.

#### Knowles-Nelson Stewardship Local Assistance Programs: Urban Green Space

Section 23.09(19), Wis. Stats.; Ch. NR 51, subchapter XIII, Wis. Admin. Code Qualified towns, villages, cities, counties, Indian tribes, and nonprofit conservation organizations as defined under s. 23.096, Wis. Stats., are eligible for up to 50% of the costs of acquisition of land and conservation easements for nature-based outdoor recreation purposes that will protect open natural space and land with scenic, ecological, or natural values in urban areas. Applications are due to the DNR by May 1 of each year. For the 2011-12 fiscal year, \$1.6 million was available for eligible projects.

#### Knowles-Nelson Stewardship Local Assistance Programs: Urban Rivers

Section 30.277, Wis. Stats.; Ch. NR 51, subchapter XIV, Wis. Admin. Code Qualified towns, villages, cities, counties, Indian tribes, and nonprofit conservation organizations as defined under s. 23.096, Wis. Stats., are eligible for up to 50% of the costs of acquisition of land or conservation easements and development of facilities for public park and recreation areas, including shoreline enhancements, for nature-based outdoor recreation purposes along urban waterways and riverfronts. Applications are due to the DNR by May 1 of each year. For the 2011-12 fiscal year, \$1.6 million was available for eligible projects.

#### Land and Water Conservation Fund

(LWCF) LWCF Act of 1965, Public Law 88-578, 78 Stat. 897; 36 CFR Ch 1, Part 59 Qualified towns, villages, cities, counties, Indian tribes, and school districts are eligible for up to 50% of the costs of acquisition of land and development of facilities for public park and recreation areas. Applications are due to the DNR by May 1 of each year. The amount of funding available varies depending upon the amount appropriated by Congress to the program within the Department of Interior's budget each year.

#### **Municipal Water Safety Patrols State Assistance**

#### Section 30.79, Wis. Stats.

Municipalities, tribes, inland lake rehabilitation and protection districts, and sanitary districts are eligible to receive up to 75% of the costs (salaries, supplies, and equipment) of operating a Boating Law Enforcement program, including conducting boating education programs, providing professional enforcement of boating laws and local regulations, and providing search and rescue for live persons. Applicants must file an Intent to Patrol form with the DNR on or before March 1 of each year. Claim forms shall be filed with the DNR on or before January 31. For the 2010- 11 fiscal year, \$1.4 million was available.

#### **Recreational Boating Facilities**

#### Section 30.92, Wis. Stats.

Counties, cities, villages, towns, sanitary districts, public inland lake protection and rehabilitation districts, and qualified lake associations are eligible for up to 50% of the costs of feasibility studies and the construction of capital improvements related to the development of safe recreational boating facilities, purchase of aquatic weed harvesting equipment, purchase of navigation aids, dredging of channels of waterways, and chemical treatment of Eurasian watermilfoil. An additional 10% may be available if a municipality conducts a boating safety enforcement and education program approved by the DNR. Projects of statewide or regional significance may be eligible for additional 30% cost-sharing assistance. Applications are due to the DNR and are reviewed and recommended quarterly by the governor-appointed Wisconsin Waterways Commission. For the 2010-11 fiscal year, over \$2.5 million was available for eligible projects.

#### **Recreational Trails Program**

### *The Safe, Accountable, Flexible, Efficient Transportation Equity Act - Title 23 United States Code (23 U.S.C.).*

Towns, villages, cities, counties, tribal governing bodies, school districts, state agencies, federal agencies, and incorporated organizations are eligible to receive up to 50% of the costs of maintenance and restoration of existing trails, development and rehabilitation of trailside and trailhead facilities and trail linkages, construction of new trails (with certain restrictions on federal lands), and acquisition of easements or property for trails. Funds are available for both motorized and non-motorized trails. Applications are due to the DNR by May 1 of each year. The amount of funding available varies depending upon federal gas excise taxes paid on fuel used by off-highway vehicles.

#### **Snowmobile Trail Aids**

Section 23.09(26) and Ch. 350, Wis. Stats.

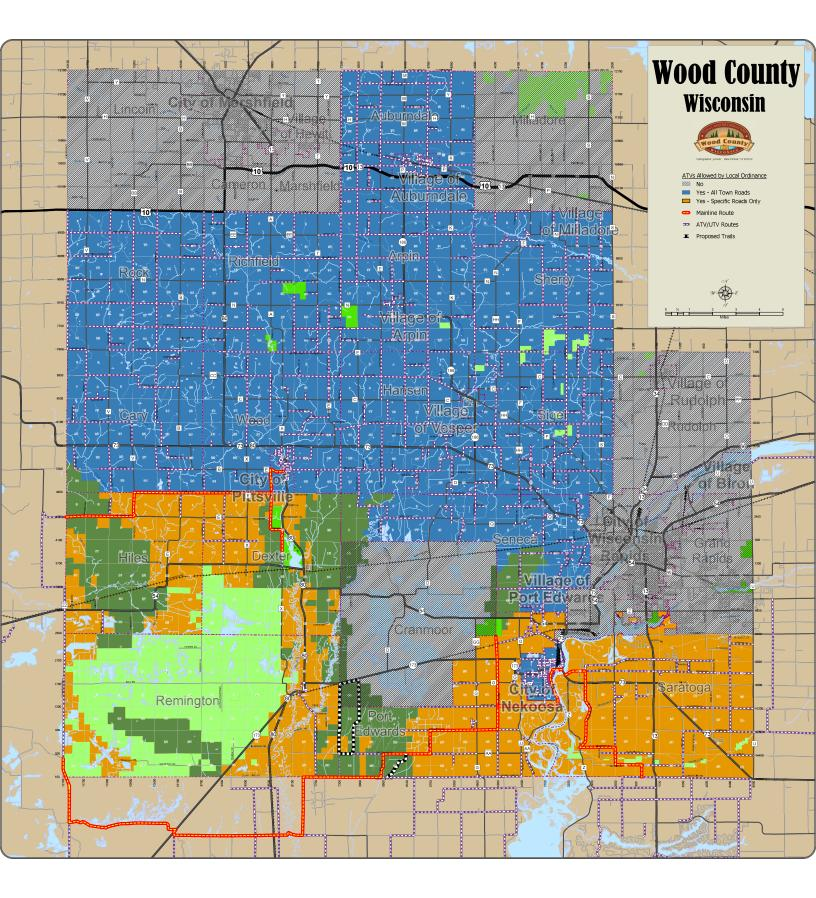
Counties are eligible for 100% (including \$ per mile caps) of the cost of approved trail maintenance, development, major bridge rehabilitation, and trail rehabilitation. Applications are due to the DNR by April 15 of each year. For the 2010-11 fiscal year, over \$7.3 million was available for eligible projects through snowmobile registration, motor fuel tax, and nonresident trail pass funds.

#### **County Snowmobile Enforcement Patrols**

Sections 350.12(4)(a)(4) and 20.370(4)(ft), Wis. Stats.; s. NR 50.12, Wis. Admin. Code County sheriff departments are eligible for up to 100% of their net costs (salaries, fringe benefits, travel, materials, supplies, etc.) associated with snowmobile patrols and enforcement. A county must file a Notice of Intent to Patrol form with the DNR on or before June 1 of each year. Claim forms shall be filed with the DNR on or before June 1. For the 2010-11 fiscal year, \$396,000 was available.



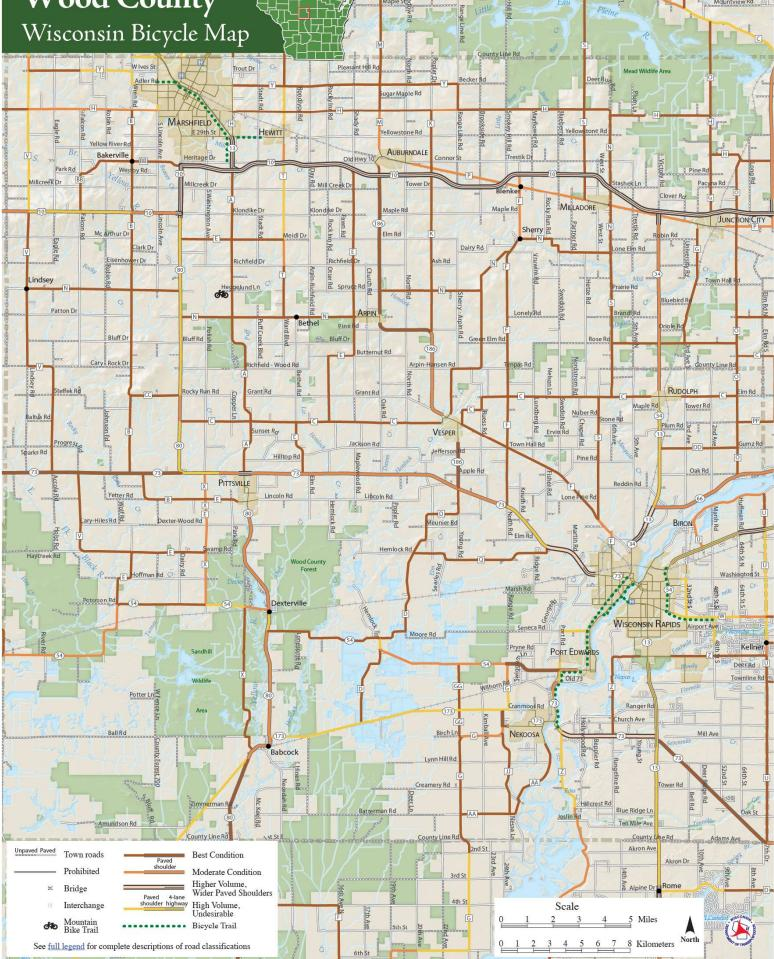
#### Wood County ATV/UTV Planning Map





Wood County Bicycle Map (WDOT)

## Wood County



aple St

Mountview Rd

The Wood County Department of Planning and Zoning along with the Parks and Forestry Department would like to thank all who participated in the planning process.





#### **Wood County Department of Planning and Zoning** 400 Market Street

P.O. Box 8095 Wisconsin Rapids, WI 54495-8095

https://www.co.wood.wi.us/Departments/PZ/ (715) 421-8466

Wood County Parks and Forestry Department River Block Building 111 W. Jackson Street Wisconsin Rapids, WI 54495

https://www.co.wood.wi.us/Departments/Parks/ (715) 421-8422